United States

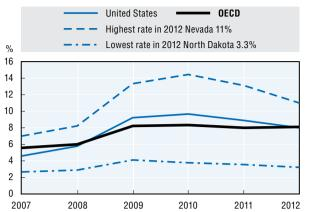
Recent policy developments

- There are efforts for greater co-ordination and integration of policies for regional development at the federal level, through White House-led councils and task forces (e.g. White House Rural Council, Partnership for Sustainable Communities, etc.).
- This more integrated policy approach has been supported by budget guideline requests to several departments to clarify the "place-based" dimension of their work.
- Regional economic development approaches in several ministries and agencies have increasingly emphasised regional innovation clusters generally, as well as in specific sectors, such as energy and manufacturing.
- Disaster recovery has been a particular focus of several federal departments focused on serving distressed areas.
- Under the White House's Neighbourhood Revitalisation Initiative, promise zones are tools to attract private investment, create jobs and improve affordable housing.

Government structure	Municipal-level	Intermediate-level	Regional or state-level
	governments*	governments	governments
Federation	35 879	3 031	50

* The municipal level here comprises only general-purpose entities, i.e. municipalities, towns and townships. Special purpose entities, i.e. special districts and independent school districts such as school boards (51 146 entities in 2012) are excluded.

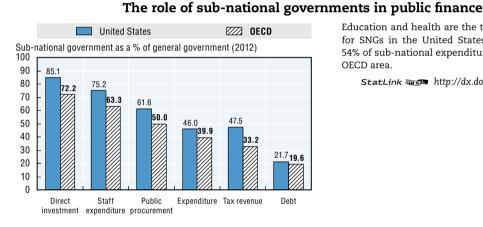
Regional development policy	1	
Lead ministry(ies) or committees	Department of Commerce (Economic Development Administration)	
Regional development framework	There is no over-arching law or strategy document. The mandate is to serve economically distressed areas through regional strategy development and public investments that support regional competitiveness.	
Urban development policy		
Lead ministry(ies) or committees	Department of Housing and Urban Development	
Urban policy framework or strategy	There is no over-arching law or strategy document. The mandate is to create strong, sustainable, inclusive communities and quality affordable homes for all.	
Rural development policy		
Lead ministry(ies) or committees	Department of Agriculture; White House Rural Council	
Rural policy framework or strategy	There is no over-arching law or strategy document.	



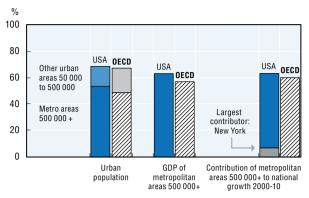
Regional disparities in unemployment trends

In recent years, the unemployment rate has soared in some states such as Nevada (11%), and the youth unemployment rate has reached 23% in South Carolina.

StatLink and http://dx.doi.org/10.1787/888933109042



The importance of urban areas

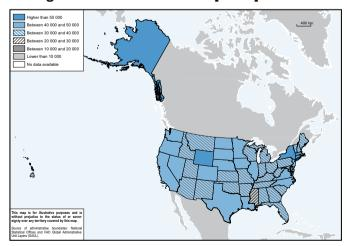


In the United States, 68% of the population lives in cities of different sizes: the share of population in metropolitan areas (urban areas with more than 500 000 inhabitants) is 53%, compared to 49% in the OECD area.

StatLink ang http://dx.doi.org/10.1787/888933109061


Education and health are the two largest spending items for SNGs in the United States: together they represent 54% of sub-national expenditure, compared to 44% in the OECD area.

StatLink and http://dx.doi.org/10.1787/888933109080



Regional differences in GDP per capita levels

The United States had the largest regional disparities in GDP per capita in OECD countries in 2010. In the previous decade regional growth was as diverse as +5.3% annually in Wyoming and -1.4% in Michigan.



From: OECD Regional Outlook 2014 Regions and Cities: Where Policies and People Meet

Access the complete publication at: https://doi.org/10.1787/9789264201415-en

Please cite this chapter as:

OECD (2014), "United States", in OECD Regional Outlook 2014: Regions and Cities: Where Policies and People Meet, OECD Publishing, Paris.

DOI: https://doi.org/10.1787/9789264201415-48-en

This work is published under the responsibility of the Secretary-General of the OECD. The opinions expressed and arguments employed herein do not necessarily reflect the official views of OECD member countries.

This document and any map included herein are without prejudice to the status of or sovereignty over any territory, to the delimitation of international frontiers and boundaries and to the name of any territory, city or area.

You can copy, download or print OECD content for your own use, and you can include excerpts from OECD publications, databases and multimedia products in your own documents, presentations, blogs, websites and teaching materials, provided that suitable acknowledgment of OECD as source and copyright owner is given. All requests for public or commercial use and translation rights should be submitted to rights@oecd.org. Requests for permission to photocopy portions of this material for public or commercial use shall be addressed directly to the Copyright Clearance Center (CCC) at info@copyright.com or the Centre français d'exploitation du droit de copie (CFC) at contact@cfcopies.com.

